# Improving Surface Water Datasets for California Benefits for Water Resource Management

#### **2022 WRPI Annual Conference**

Resilience Panel April 7, 2022



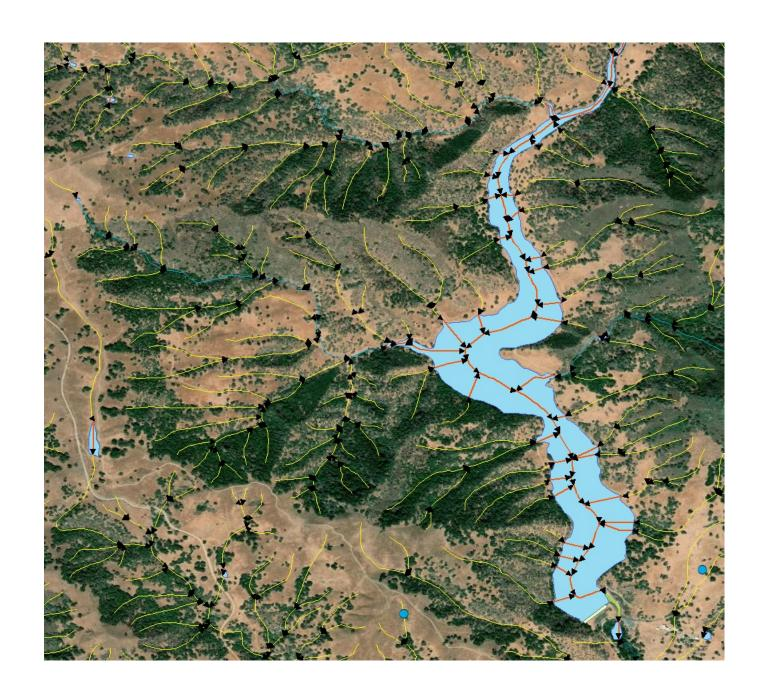
#### Joel Osuna-Williams

**Project Manager** Center for Geospatial Science and Technology

#### What is NHD?

#### **Overview**

- National Hydrography Dataset
- Nation-Wide GIS Dataset
  - O What is GIS Data?
- Provided and Hosted by USGS
- Hydrography/Surface Water
  - Rivers
  - Lakes
  - Swamps
  - Canals
  - Springs
  - o Etc.
- Available Publically
- Authoritative to Many Agencies



## **CGST's History With NHD**

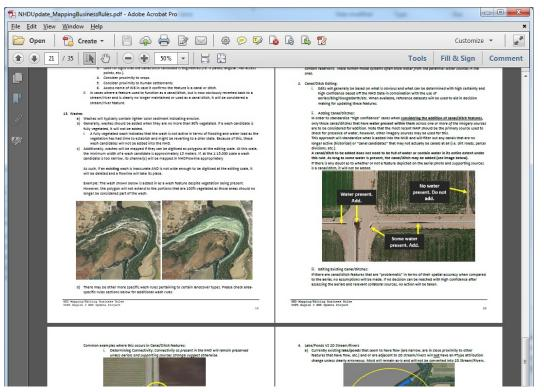
- 10+ Years Working with NHD
- 8+ Years as CA Substewards of NHD
- Multiple Collaborations/Projects
- Substewardship and Going Beyond Data Deliverables:
  - Working with stakeholders
  - Increased awareness of and user engagement with NHD
  - Development of mapping standards for CA











## **CGST's History With NHD**

Data Stewardship, User Engagement, and Benefits for All


#### **BENEFICIARIES NHD RESULTS** NHD Update Regional Cooperation Tools Agencies Cohesive Data Tribal NHD Data Maintenance **Nations** NHD Utility Planning Toolset State Communication Agencies NHD Hydro Awareness General **Events** User Public Hi-Res NHD Engagement Federal Plus Better Agencies NHD Schema Stewardship NHD Suband Rules Stewards

#### **CA DWR and CSU Collaboration**

#### **Background**

- CA Drought Funding Origin
- Official State Stewardship in 2016
- Leveraging established NHD expertise and workflow at CSUs
  - Northridge: CGST
  - o Chico: GIC
- Opportunities for students and young professionals

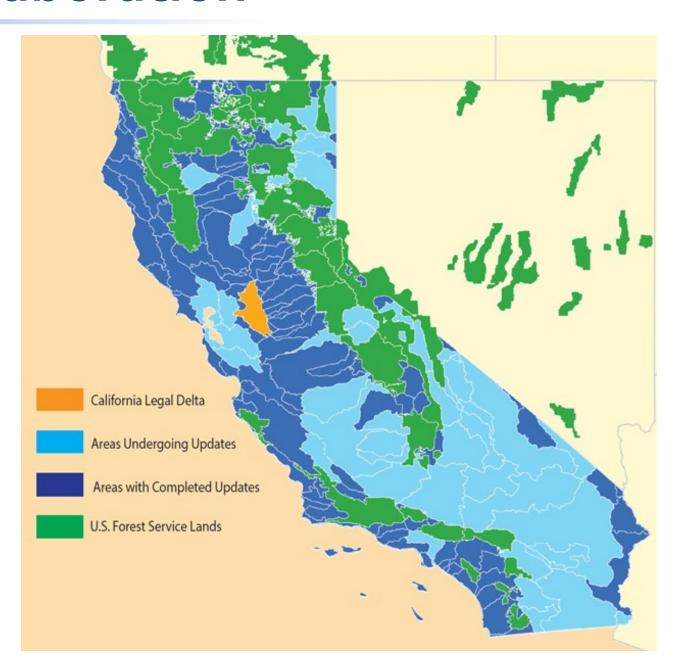




#### **CA DWR and CSU Collaboration**

#### **Current Work**

- Slated for next 4 years
- Realizing a fully updated NHD for all of CA
  - Including US Forest Service (USFS)
     Lands
  - ~80% of CA area completed or nearly completed by CSUs
  - ~20% of CA area remains in USFS Lands
- Pilot testing new methodologies
  - Higher resolution updates
  - Deriving local res NHD from LiDAR
  - Other focused feature improvements and representation

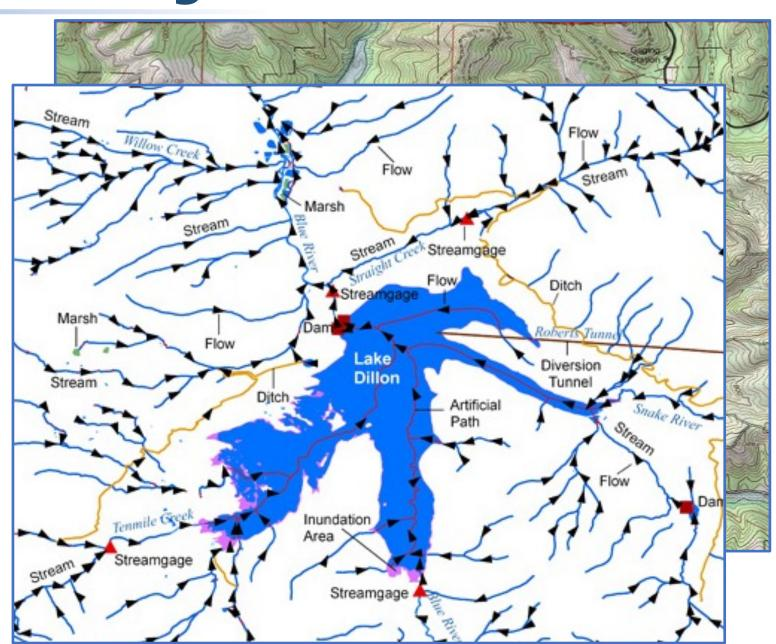


### NHD Beyond Map Making

#### **NHD** as a Cartographic Product

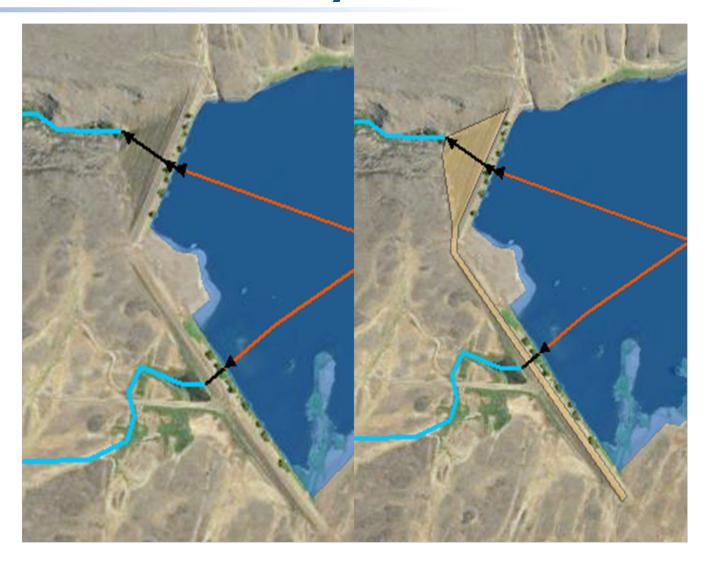
- Staple/most common use case
- Topographic maps/basemaps
- Reference layer for hydrography
- Water feature type labels and water feature names

But... NHD has many more uses beyond map making!



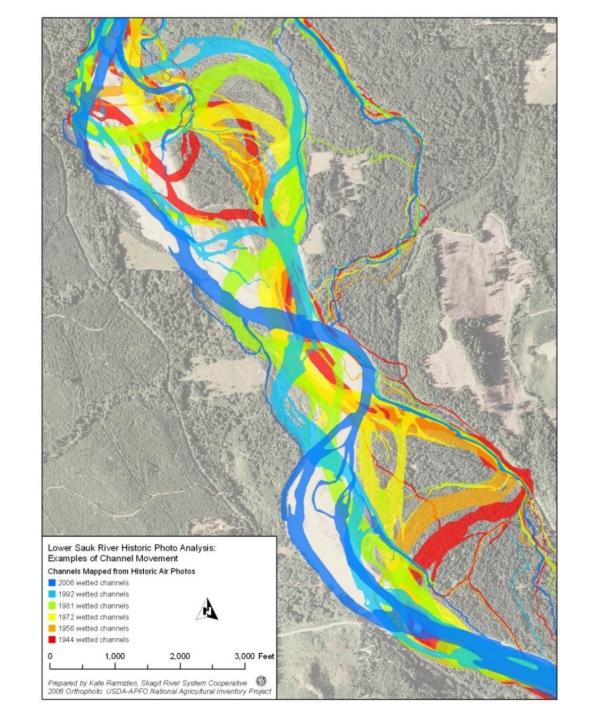
### Surface Water Resource Inventory

- Current and Up-To-Date
- Reflecting Real-World Conditions
  - Through wealth of NHD data components
- Consistent
- Robust
- Helps Support:
  - ✓ Water Resource Management
  - ✓ Watershed Health Assessments



# **Change Analysis**

- Date Stamps
- Metadata
- Visualize and Analyze Change Over Time
- Directly Supports Work In:
  - ✓ Climate change analysis
  - ✓ Predictive modeling
  - ✓ Emergency response
  - ✓ Urbanization/development and human use impacts

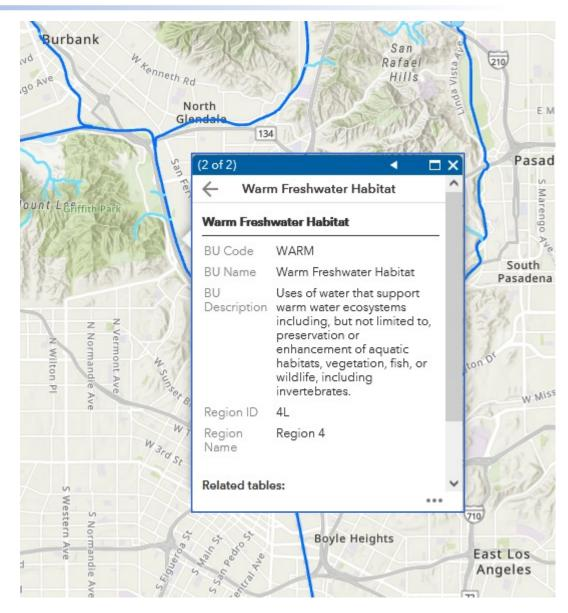


### NHD as a Base Hydrographic Dataset

- CA Water Board's Basin Plan Mapping Project
  - Used NHD as Base Dataset
  - Statewide
  - Associated Regional and State Basin Plan Information to the NHD:
    - Water Quality Objectives
    - Beneficial Uses
    - Total Maximum Daily Load Thresholds
    - Other Descriptive Attributes

CA Basin Plan Beneficial Use Viewer:

https://gispublic.waterboards.ca.gov/portal/apps/webappviewer/inde x.html?id=116f7daa9c4d4103afda1257be82eb16

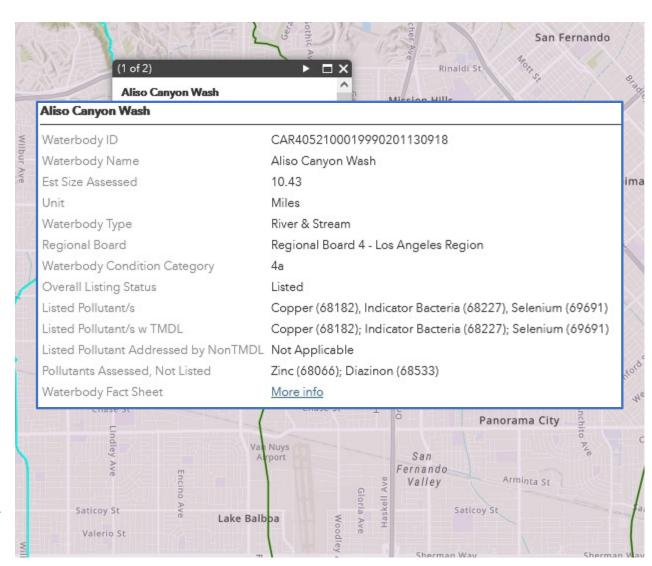


### NHD as a Base Hydrographic Dataset

- CA Water Boards WQ Integrated Report
  - Federal Clean Water Act (CWA)
  - Quality of Surface Waters
    - Assessment of Pollutant Levels
  - 305(b) Reporting: Sets Condition
     Categories for Assessment
  - 305(d) Reporting: Lists Impaired
     Waters
  - Uses NHD as base dataset for map viewer with TMDL data

CA WQ Integrated Report Map:

https://waterboards.maps.arcgis.com/apps/webappviewer/index. html?id=e2def63ccef54eedbee4ad726ab1552c



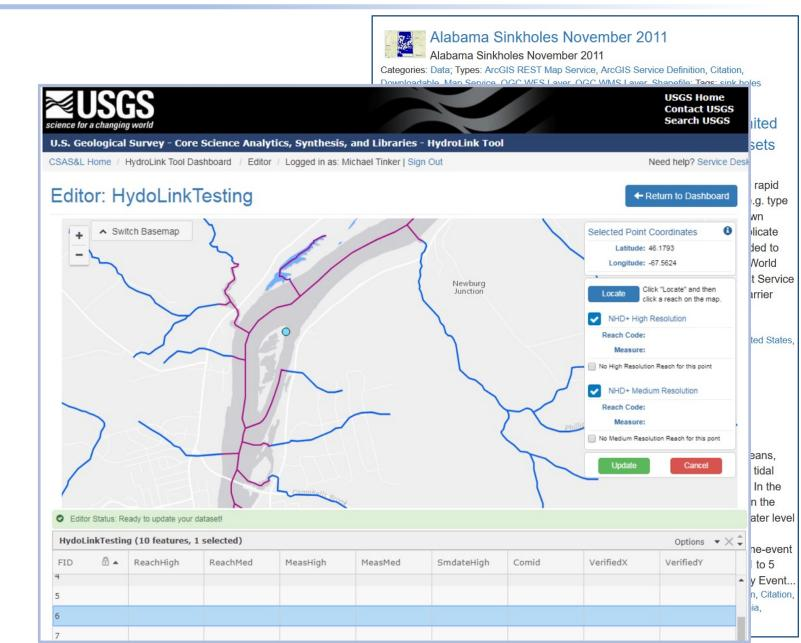
# Hydro Addressing/Linking User Data to NHD

- Associating User Data to NHD
- Examples:
  - Biological Data
    - ✓ Fish spawning sites
    - ✓ Rare species locations
  - Infrastructure Data
    - ✓ Monitoring stations
    - √ Gates
    - ✓ Fish screens
  - Environmental Impact Data
    - ✓ Hazardous events
    - ✓ Pollution site

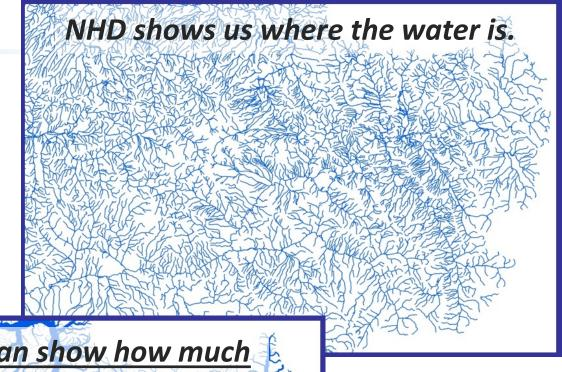


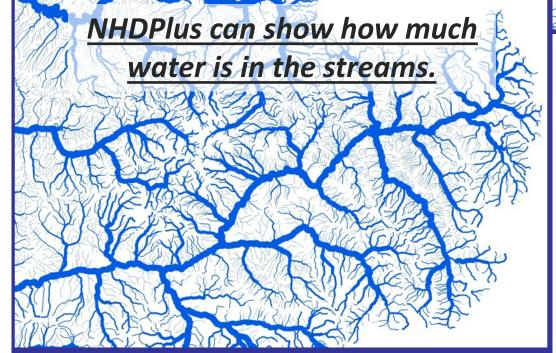
## Hydro Addressing/Linking User Data to NHD

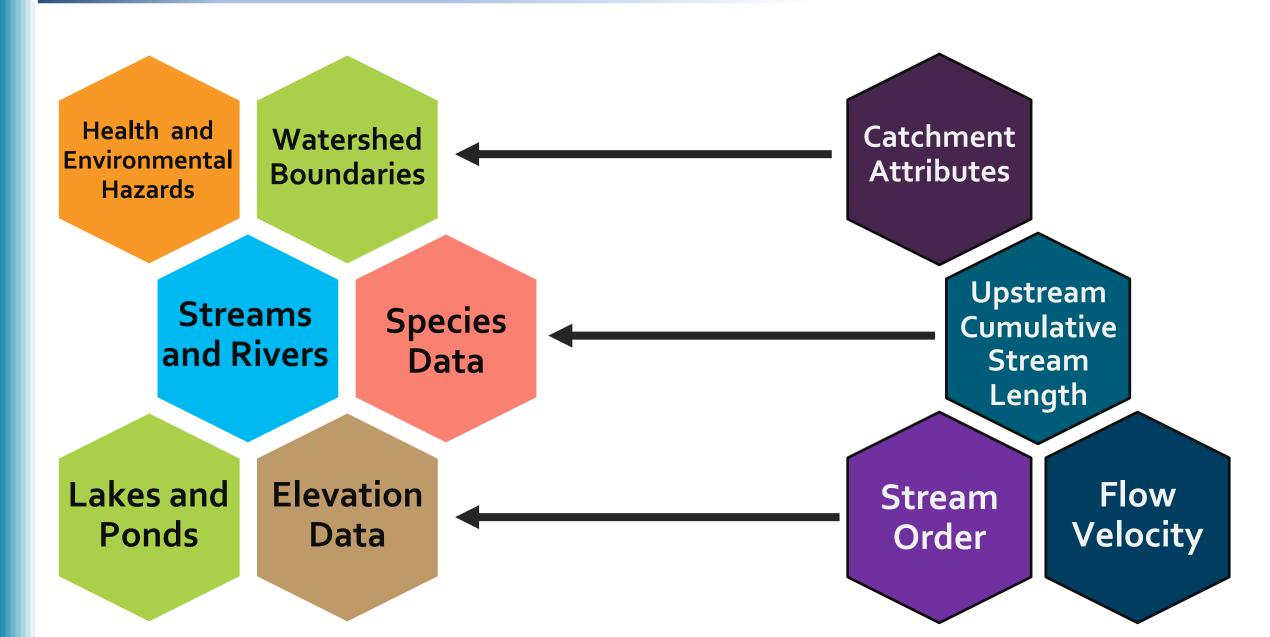
- Benefits
  - Association with NHD and better data compatibility
  - Ease of maintenance
  - Data sharing
- Compilation of Linked Data
  - USGS NHD Linked Data Registry: <a href="https://www.sciencebase.gov/catalog/it">https://www.sciencebase.gov/catalog/it</a> em/530d0115e4b08f991722dce3
- USGS Hydro Addressing Tool
  - Accessible
  - Largely Automated
  - Flexible

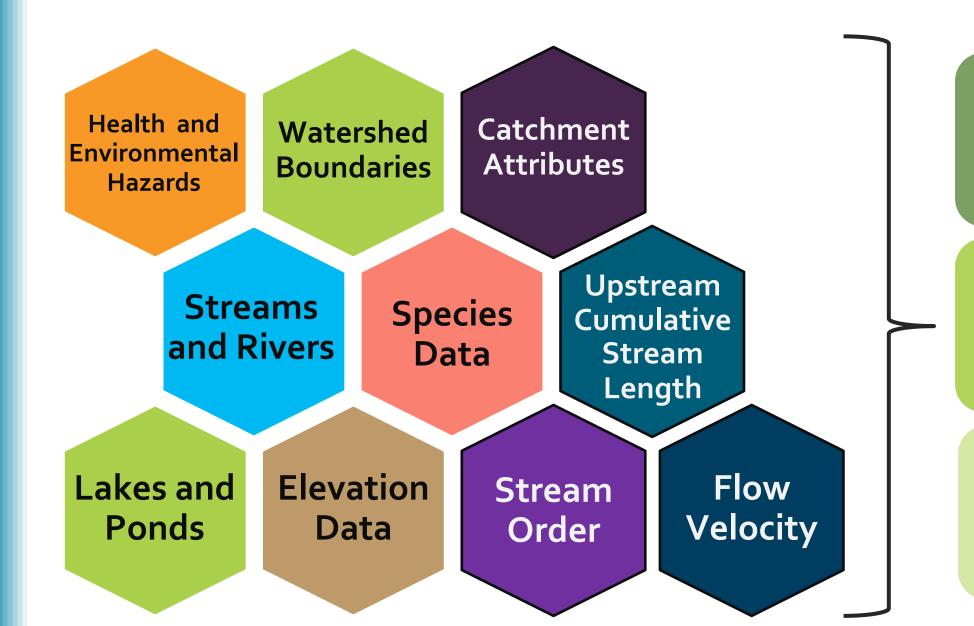


- Derived from NHD
- Value Added Attributes:
  - Stream Order
  - Mean Annual Flow
  - Average Flow Velocity
  - Precipitation
  - Temperature
  - o ...and more!










Temporal/ Historical Studies

Comprehensive Analysis Using Contemporary Conditions

> Predictive Analysis/ Modeling

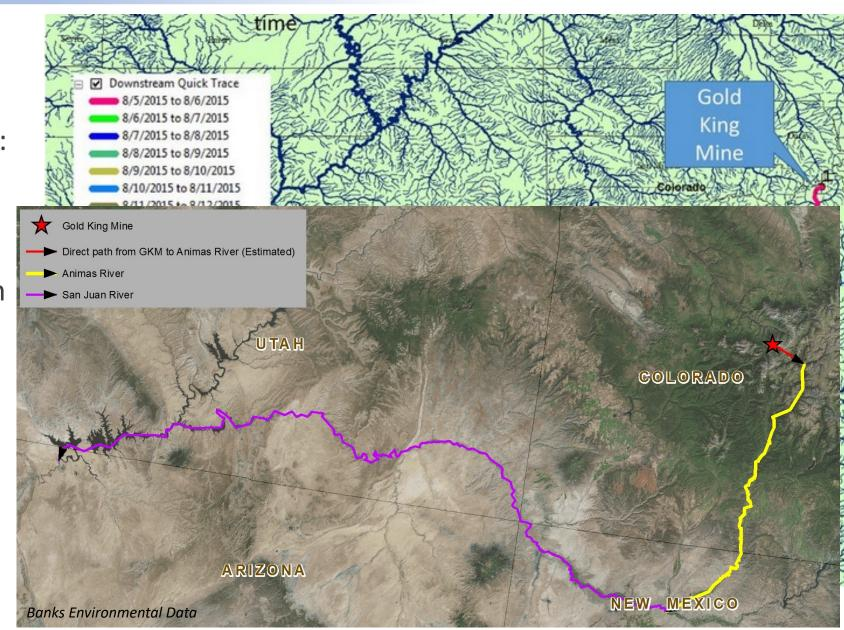
#### **Gold Kings Mine Case, 2015**

- Southwestern Colorado
- US EPA mine inspection
- Accidental release of 3 million gallons of acidic, metal-rich mine wastewater to Cement Creek and Animas River
- Toxic spill modeling tool by Center for Water Science and Engineering (Virginia)
  - O NHD
  - NHDPlus
  - Forecasting downstream transport of contaminated water
  - Real-time emergency planning and response potential



#### **Gold Kings Mine Case, 2015**

- Modeling Components
  - O Time of Arrival Analysis:
    - √48 hours
    - √8 day
  - Validation Using StreamGauges
- Appropriate and timely response to impacts:
  - ✓ Drinking Water
  - ✓ Recreation
  - ✓ Irrigation



#### **Future of NHD**

- Higher Resolution Data
  - LiDAR
  - Elevation
  - Modeling
  - Automation/Machine Learning
- Shift to 3D Modeling
- Seasonality and Periodicity Modeling
  - Addressing regional impacts of drought and climate change
- Benefits to Water Resources:
  - ✓ More Detail
  - ✓ More Accuracy
  - ✓ More Data Compatibility


#### INTRODUCING THE 3D HYDROGRAPHY PROGRAM

#### A New Approach to Water Data

Building on the decades of experience developing and managing the National Hydrography Datasets, the USGS is establishing the 3D Hydrography Program (3DHP) initiative to completely refresh the Nation's hydrography data and improve discovery and sharing of water-related data.

When fully implemented, 3DHP is estimated to provide more than \$1 billion in benefits every year, in addition to myriad societal benefits. Additionally, decisions that directly affect water would be better informed. The next generation of surface water mapping under the new 3DHP will incorporate the most relevant and impactful components of the existing hydrography data and accomplish major spatial accuracy improvements. The resulting products and services will be freely available and openly accessible.

The 3DHP will significantly improve the level of detail, currency, and inclusion of hydrography data by deriving a 3D stream network and hydrologic units from accurate, high-quality 3D Elevation Program (3DEP) data, as well as hydrologically enhanced digital elevation and other surfaces to support



ources/Usage: Public Domain.

igure 2: The 3D Hydrography Program aims o align hydrography and elevation data.

## Thank you!



#### **Joel Osuna-Williams**

Project Manager

Center for Geospatial Science and Technology

CSU, Northridge

joel.osuna@csun.edu