Conservation and Management of the Santa Ana River Watershed: Estimating Genetic Diversity of the Santa Ana Speckled Dace (Rhinichthys osculus) Stacey A. Nerkowski, Liane R. Greaver, Pia VanMeter, Jay VanMeter, and Anthony E. Metcalf **Department of Biology**



INTRODUCTION

One of the largest river basins in the Southern California region is the Santa Ana River watershed which covers 6,900 km² in parts of three California counties including San Bernardino, Riverside, and Los Angeles (SAWA 2009; SAWPA 2004) (Figure 2). Watersheds, as a collective drainage system for multitudes of smaller tributaries, provide a large part of the water resources to heavily populated areas. The U.S. Environmental Protection Agency lists 153 watershed systems within California. The study of these watersheds is integral to the health of the growing California population. The persistence of species that reside in the waters of these systems is indicative of the stability of the waterways. To this end, studying the evolution of species within these waterways is necessary. One such species is the small native minnow fish, Rhinichthys osculus, the speckled dace. The Santa Ana Speckled Dace is a small, cyprinid fish approximately 80mm (Figure 1) in length and inhabits environments containing shallow cobble, gravel riffles and mixed sand habitats with overhanging riparian flora which provide a defensive measure to the fish from predators (Moyle & Marchetti 2006); although they can inhabit environments that are fairly open. The Santa Ana Speckled Dace once occupied the majority of the Santa Ana, San Gabriel and Los Angeles River systems but due to anthropogenic effects, their habitat has become highly fragmented. They were reported extirpated from the Los Angeles River system in the early 1990's which was most likely attributed to the urbanization of the watershed and creation of water divisions (SAWPA 2004). The populations of the Santa Ana Speckled Dace are highly effected by climatic events such as fire and floods. In 1995, the Santa Ana Speckled Dace was listed as a species of special concern by California Department of Fish and Game. Then in 1998 it was listed as a species of concern by the United States Forest Service. The Santa Ana Speckled Dace was not listed as a federally protected endangered species due to the lack of formal peer reviewed taxonomic description including a genetic description of the taxon and population level diversity (Moyle & Marchetti 2006).



Figure 1. Rhinichthys osculus, the Santa Ana Speckled Dace (University of California Agriculture and Natural Resources, 2012)

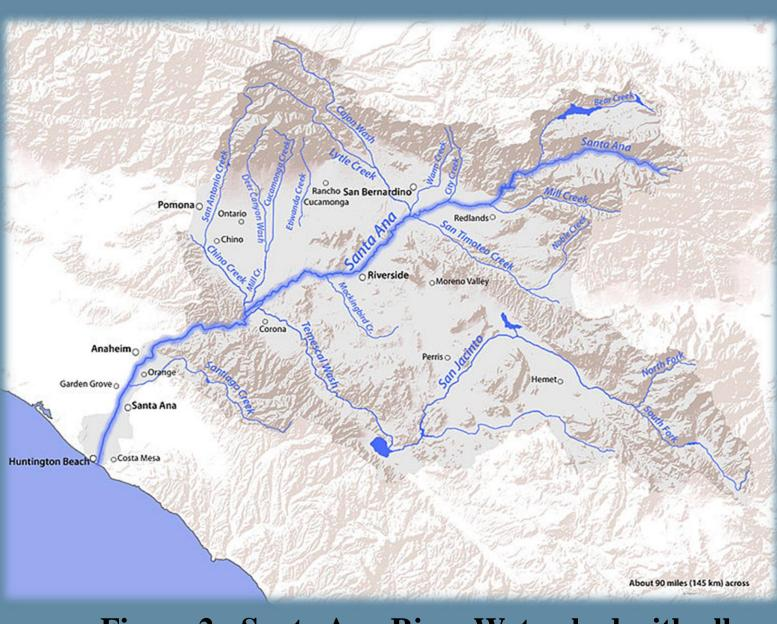


Figure 2: Santa Ana River Watershed with all drainages identified (taken from USGS).

METHODS

COLLECTION

In collaboration with the United States Forest Service and California Department of Fish and Wildlife, R. osculus samples were obtained from various sites within the Santa Ana watershed including Plunge Creek, City Creek, Twin/Strawberry Creek, Cajon Creek, Lytle Creek and Indian Creek wit. R. osculus samples were also acquired for the San Gabriel Watershed, Central Coast, Owens River and Colorado River populations using proper electroshocking technique under accordance with permits issued to the Metcalf Lab by the United States Forest Service. For each specimen that has been collected by the Metcalf Lab, GPS coordinates were taken from the sampling location on the designated tributary.

MOLECULAR METHODS

Each R. osculus sample underwent DNA extraction using published extraction protocols. DNA extractions were then visualized using agarose gel electrophoresis. Each sample underwent amplification using PCR and the corresponding LI-COR labeled primer for mtDNA's cyctochrome-b and d-loop. PCR amplicons were then sequenced and analyzed on a LICOR model 4300 automated **DNA** analyzer.

EFFECTS OF FIRE AND FLOOD

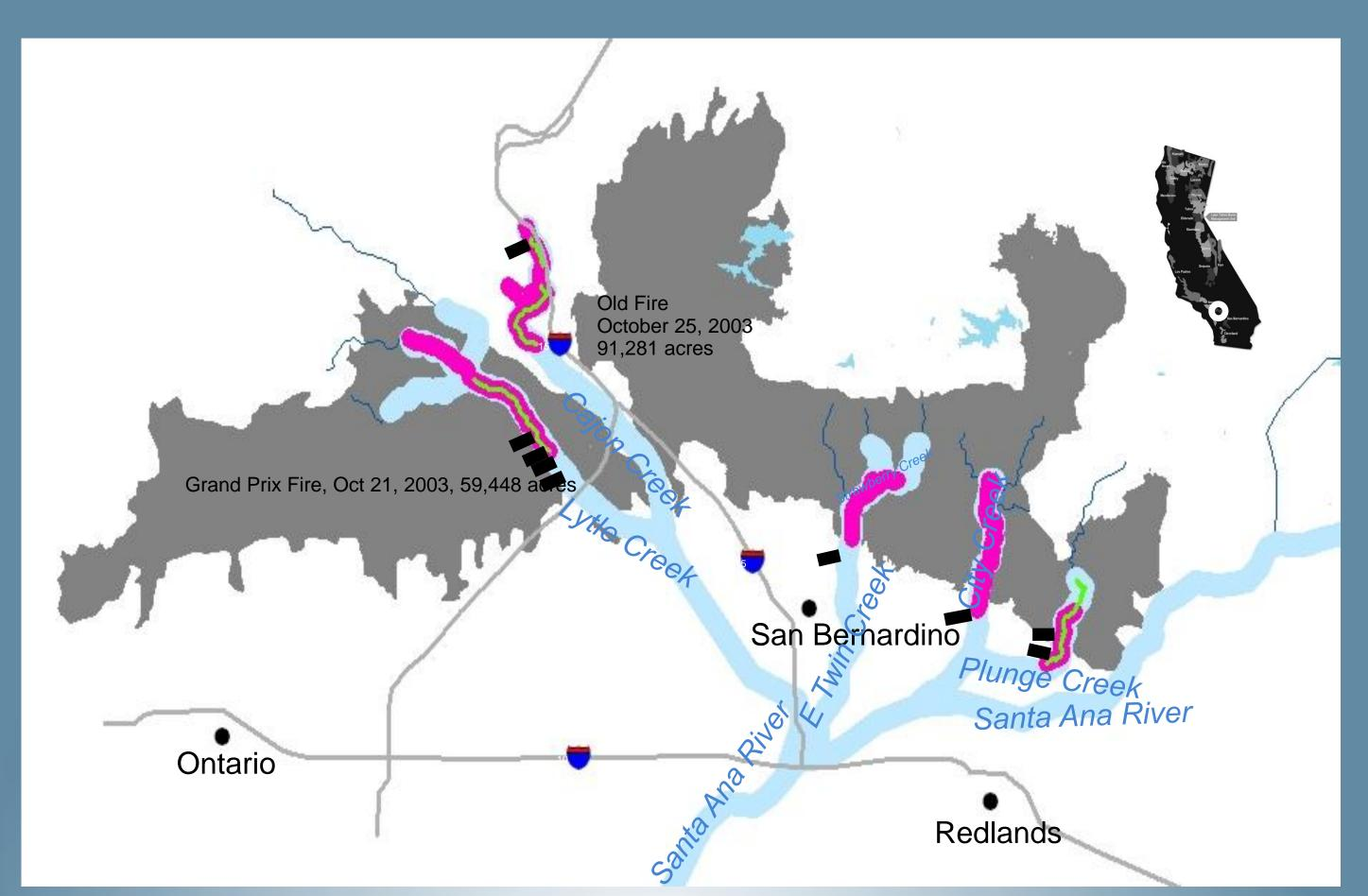


Figure 3: Santa Ana Speckled Dace in the Fire Affected Areas*:

In October 2003, two major fires affected the five northern most tributaries of the Santa Ana River Watershed system. Following these fires were times of heavy pluvial rains which resulted in flooding within these tributaries. Prior to the fires and flood of 2003 and 2004, the Santa Ana Speckled Dace had reported populations in Lytle Creek, Cajon Creek, Twin/Strawberry Creek, City Creek and Plunge Creek. Following the events of 2003-2004, the populations within Twin/Strawberry and City Creek were extirpated (Figure 3). Upon phylogenetic analysis of mtDNA's d-loop marker (Table 1, Figure 4), the greatest amount of genetic variation as well as unique haplotypes occurred within these extirpated populations.

RESULTS

 Table 1: D-loop haplotypes within and among drainages of the Santa Ana Watershed. Fifteen
 haplotypes were observed from 46 individuals.

Drainage	Sample size sequenced for d-loop as of today	Number of haplotypes (A-O)	Number of haplotypes unique to the drainage	Pre- 2002 Dace	2002- 2003 Dace	Post Fire and Flood Dace Persistence 2003-2007	Loss of Unique Haplotypes
Lytle	N=10	C(9), N(1)	N(1)	Y	Y	Y	?
Cajon	N=12	A(1),C(7) F(3), O(1)	O(1)	Y	Y	Y	?
E Twin/ Strawberry	N=12	C(1),G(3),H(3), I(1),J(1),K(1), L(1),M(1)	I,J,K,L,M(1)	Y	Y	Ν	Y
City	N=4	B(1),D(1),E(1),F (1)	D,E(1)	Y	Y	N	Y
Plunge	N = 8	A(4),B(2),C(2)	None	Y	Y	Y	?



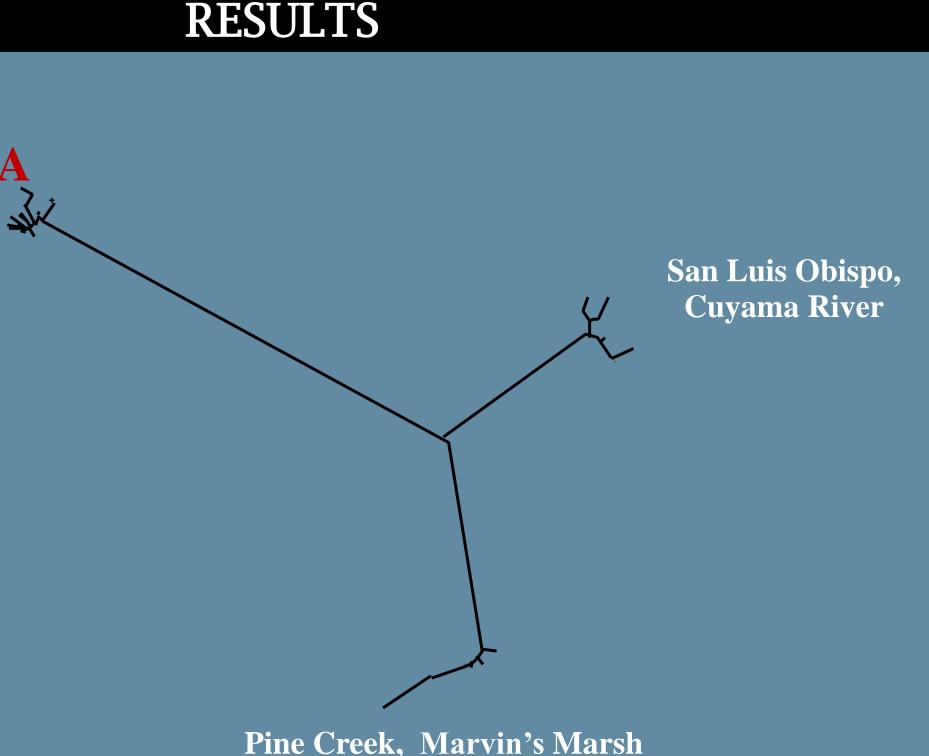
Current (post-fire and flood) **Recent (pre-fire)** Historic Fish Passage Barrier

	San Gabriel and Santa Ana Watershed (Santa Ana Speckled Dace)
	0.01
	Figure 4: Phylogenetic re California. The fifteen ha location "A."
1.	The genetic distance between 6-7%, whereas the genetic dis
2.	Each of the three geographic and cyt-b sequence suggesting
3.	Therefore, the Santa Ana S conservation and maintenance
	CUI
Tw	o issues that are proposed by t
1.	The taxonomic relationship Central Coast and Owens Riv • To further address this
2.	 The relationship among Sant is critical for within watershe Microsatellites have be examine population str
3.	Entering all genetic data into
	oyle P.B., Marchetti M.P. (2006 odel. <i>Bioscience</i> , 56, 515-524.

Watershed Association.

SAWPA (2004). Old, Grand Prix, and Padua Fires (October, 2003): Burn Impacts to Water Systems and Resources. Santa Ana River Watershed Area. San Bernardino National Forest, California. Summary Report. Santa Ana Watershed Project Authority.

• Funding and Support from: **CSUSB** Associated Students Inc. **CSUSB Department of Biology** Water Resource Institute @CSUSB Savannah River Ecology Lab California Department of Fish and Wildlife **US Forest Service – San Bernardino**



elationships among Speckled Dace in Southern aplotypes described in Table 1 are all found within

Santa Ana Speckled Dace and the above drainages is approximately ances within regions ranges from 0.0%- 0.3%

locations are reciprocally monophyletic for mitochondrial d-loop independent evolutionary trajectories.

speckled Dace is a good indicator species for the long term of the Santa Ana Watershed.

RRENT STUDY QUESTIONS

he mtDNA work are:

of the Santa Ana Speckled Dace to other Speckled Dace in the er Drainages.

question nuclear intron sequences will be analyzed.

Ana Speckled Dace populations within the Santa Ana Watersheds d management strategies.

en characterized and identified for *R.osculus* which will allow us to ucture and other population genetic parameters.

GIS for landscape level analyses of the Santa Ana Watershed.

REFERENCES

5) Predicting Invasion Success Freshwater Fish in California as a

SAWA (2009) Santa Ana Watershed Association 2008-2009 Annual Report. Chino: Santa Ana

ACKNOWLEDGMENTS

*The Southern California Native Fresh Water Fauna Working Group (SCNFWFWG)